

First Mars Express Science Conference

eesa

#### **Mapping Phobos Using Mars Express HRSC / SRC Images**

Thomas C. Duxbury Jet Propulsion Laboratory California Institute of Technology

H. Hoffman, J. Oberst and B. Giese DLR, German Space Agency, Berlin, Germany

R. Kirk, US Geological Survey, Flagstaff, Arizona

G. Neukum, Freie University, Berlin, Germany

and the HRSC Co-I Team



ESTEC Noordwijk, Netherlands 24 February 2005

HRSC Co-I Team



📕 🔚 💳 💶 💶 💶 💶 📰 💳 📟 🔚 🖸 🛛 🛛 European Space Agency



eesa



# Mars Express Potential

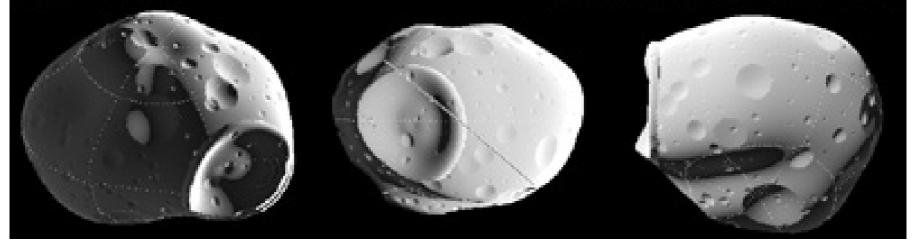
Updating the current Viking-based Phobos global control network, the geoid model, the rotational model with forced librations, the orbital model with secular acceleration, the digital terrain/image models and cartographic map products using the new Mars Express HRSC/SRC images has begun. The global control network will be increased from 320 to over 3,000 points allowing a high higher degree and order harmonic expansion to be used to define global shape. The generation of the global control network will include solving for the Phobos orbit and rotational state. The images already indicate that a 12 - 13 km orbit position correction is needed. Determining whether years of HRSC/SRC observation, giving complete orbital coverage. Both the combination of improved shape model (moments of inertia) and higher spatial resolution from the HRSC/SRC images over Viking r this is due to secular acceleration will require a few will enable the amplitude of forced rotational libration, about 0.9 deg, to be determined more precisely as well. Combining all of these results will allow high-resolution digital terrain models (DTM's) and digital image models (DIM's) to be produced, useful for future sample return missions such as the Russian GRUNT mission.







#### ENCOUNTER: 2004 MAR 27 09:06:41



\*\*\*\* MEX \*\*\*\*\* \*\*\*\*\* SUN \*\*\*\*

ORBIT NO: 2280	TFP 1	RNG	LAT	LNG	LAT	LNG	PHASE
SCET - UTC	HR:MN	KM	DEG	DEG	DEG	DEG	DEG
2005 NOV 21 23:50:48	-1:17	486.	40.8	258.0	-12.0	16.8	119.5
2005 NOV 21 23:51:18	-1:16	402.	41.8	260.8	-12.0	16.4	117.0
2005 NOV 21 23:51:48	-1:15	318.	43.0	265.3	-12.0	16.0	113.2
2005 NOV 21 23:52:18	-1:15	237.	44.7	273.8	-12.0	15.6	106.8
2005 NOV 21 23:52:48	-1:15	163.	45.7	291.7	-12.0	15.2	94.1
2005 NOV 21 23:53:18	-1:14	108.	37.8	329.7	-12.0	14.8	65.3
2005 NOV 21 23:53:48	-1:14	109.	8.4	10.1	-12.0	14.4	20.9
2005 NOV 21 23:54:18	-1:13	165.	-12.0	29.9	-12.0	14.0	15.5
2005 NOV 21 23:54:48	-1:12	240.	-20.7	39.1	-12.0	13.6	25.8
2005 NOV 21 23:55:18	-1:12	321.	-24.9	44.0	-12.0	13.2	31.7
2005 NOV 21 23:55:48	-1:11	405.	-27.3	46.9	-12.0	12.9	35.3
2005 NOV 21 23:56:18	-1:11	489.	-28.8	48.7	-12.0	12.5	37.7
2005 NOV 21 23:56:48	1111	c574.	- <u>29.9</u>		-12.0	12.1	39.3
HRSC Co-I Team							



24 FEB 2005

ORBIT:

265

🖣 💳 💶 🔚 🚍 🖶 💶 🚺 🚺 🚺 🔚 💳 💷 🔚 🔽 🛛 🛛 European Space Agency

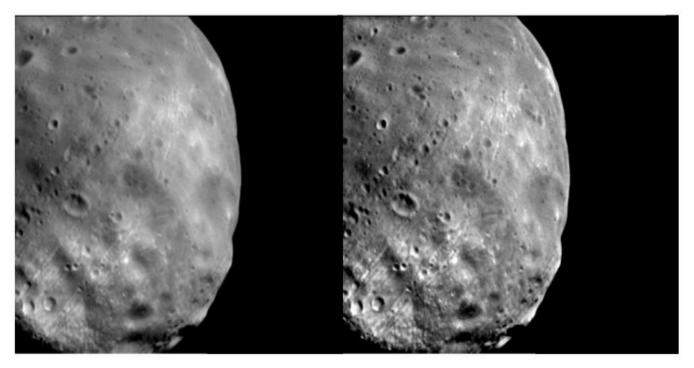
3 of 8



FIRST MARS EXPRESS SCIENCE CONFERENCE

## **Processing Phobos Images**

#### Photoshop / Filter / Sharpen / Unsharp Mask



STRETCHED

eesa

UNSHARP MASKED



24 FEB 2005

HRSC Co-I Team

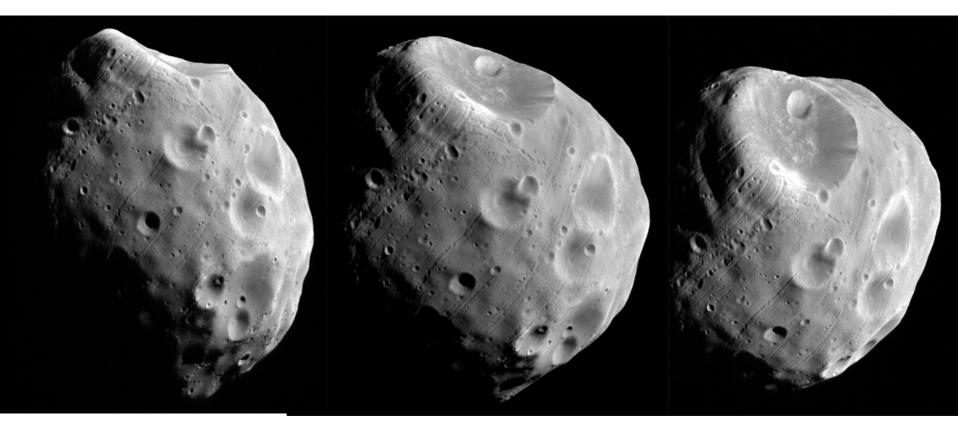
4 of 8



JPL

] 💳 💶 🔚 🚍 🖶 🚺 🚺 🚺 📰 📰 🚍 🎟 🔚 🖸 🛛 🛛 European Space Agency







24 FEB 2005

HRSC Co-I Team





💳 🚺 🏣 🚍 🛨 🚺 🚺 🚺 🔚 🚍 🚍 🔚 🔁 🖸 European Space Agency

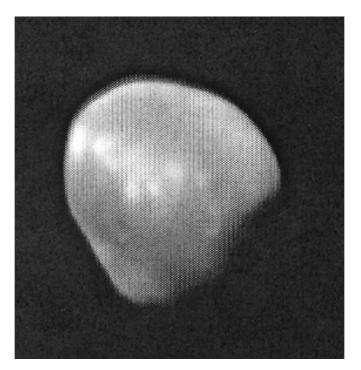


eesa

FIRST MARS EXPRESS SCIENCE CONFERENCE

### **DEIMOS IMAGE**









24 FEB 2005

HRSC Co-I Team

6 of 8

💶 🔚 🖶 🗭 🚺 🚺 💶 📰 🚍 📖 🔚 🖸 🛛 European Space Agency



• Phobos Forced Rotational Libration Amplitude is a Function of Moments of Inertial / Density Homogeneity

> A =  $2e \sin f / (1 - 0.33 \gamma); \gamma = (A^2 - B^2) / (A^2 + B^2)$ Observed (Viking Control Network): 0.9 deg Predicted (Viking Shape Model) : 0.8 deg

- Mars Express Goal
  - Many Images Giving Complete / Redundant / Overlapping Stereo Imaging as well as High Sampling / Good Distribution of True Anomaly f
    - Improve Control Network / Observed Forced Libration Amplitude
    - Improve Shape (Moments of Inertia) Model
  - MARSIS Radar Sounding to Directly Observe Internal Structure
  - Multispectral Observations (OMEGA, SPICAM, PSF) to Observe Composition
  - MaRS to Observe Mass, Dynamical Oblateness (Moments of Inertia)
  - ASPERA to Observe Orbit Environment



24 FEB 2005

European Space Agency





## **SECULAR ACCELERATION**

- Phobos is Ahead of its Predicted Orbital Position from Earth-based, Mariner 9, Viking Orbiter, and Phobos 88 Data
  - MGS MOC (Imaging of Phobos and Shadow) and MOLA (Ranging and Shadow IR) see Increased Secular Rate During Last 6 Years
  - MER Rovers see 11-12 km Orbital Advance during Solar Transit Images
  - HRSC / SRC see 11-12 km Orbital Advance from Direct Imaging
- Mars Express Goal

eesa

- Image Phobos Over Long Time Period (many years), to Observe Secular Acceleration and Predict Remaining Orbital Lifetime (~50 M Years)
  - Periodic Star Images for Precision Pointing



European Space Agency